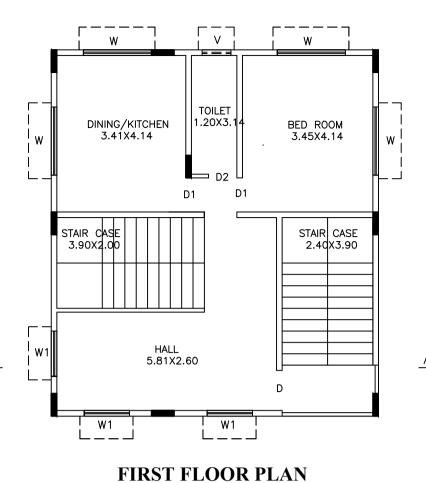
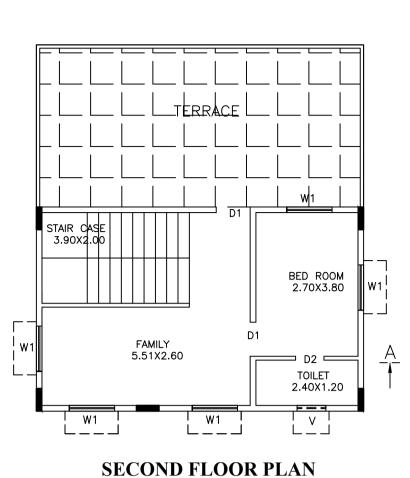
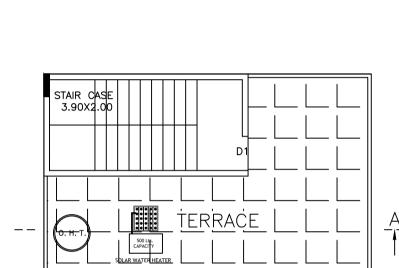


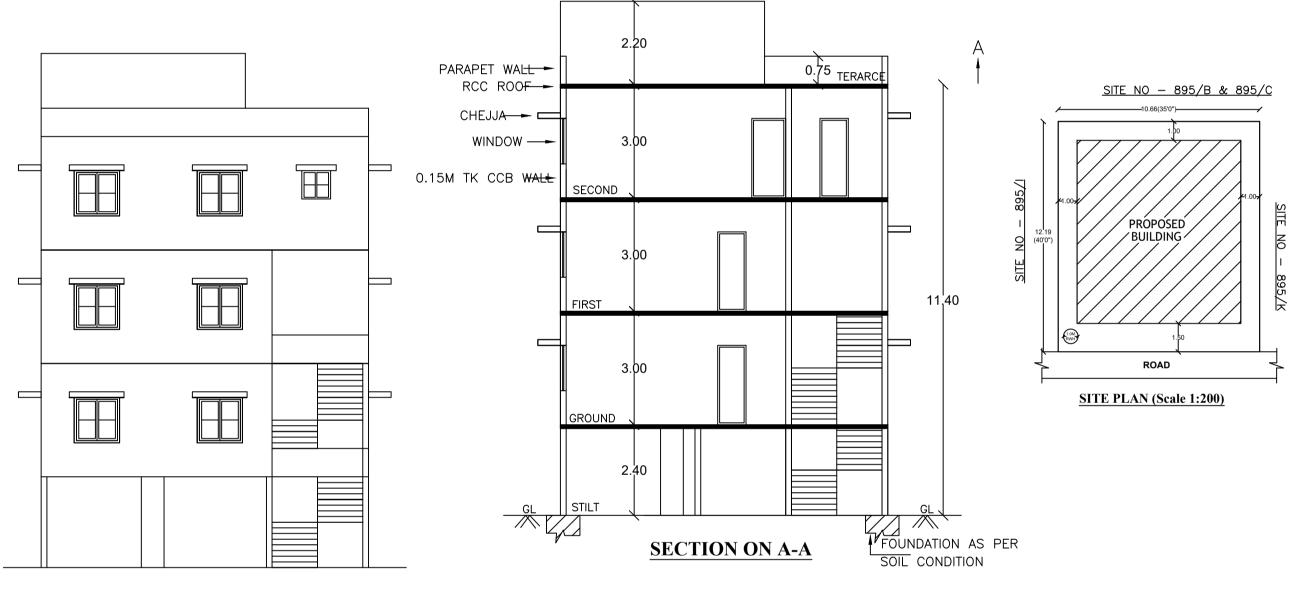
**GROUND FLOOR PLAN** 







TERRACE FLOOR PLAN



FRONT ELEVATION

Block :A1 (RESIDENTIAL BUILDING)

Floor Name	Total Built Up Area (Sq.mt.)	Deductions (Area in Sq.mt.)  StairCase Parking		Proposed FAR Area (Sq.mt.)	Total FAR Area (Sq.mt.)	Tnmt (No.)	
	Alea (Sq.IIII.)			Resi.	(Sq.m.)		
Terrace Floor	14.58	14.58	0.00	0.00	0.00	00	
Second Floor	46.76	0.00	0.00	46.76	46.76	00	
First Floor	83.92	0.00	0.00	83.92	83.92	01	
Ground Floor	83.92	0.00	0.00	83.92	83.92	01	
Stilt Floor	83.92	0.00	73.59	0.00	10.33	00	
Total:	313.10	14.58	73.59	214.60	224.93	02	
Total Number of Same Blocks	1						
Total:	313.10	14.58	73.59	214.60	224.93	02	

SCHEDULE OF JOINERY:

BLOCK NAME	NAME	LENGTH	HEIGHT	NOS
A1 (RESIDENTIAL BUILDING)	D1	0.60	2.10	01
A1 (RESIDENTIAL BUILDING)	D2	0.75	2.10	03
A1 (RESIDENTIAL BUILDING)	D1	0.90	2.10	05
A1 (RESIDENTIAL BUILDING)	D	1.06	2.10	02

SCHEDULE OF JOINERY:

BLOCK NAME	NAME	LENGTH	HEIGHT	NOS
A1 (RESIDENTIAL BUILDING)	W2	0.76	1.20	03
A1 (RESIDENTIAL BUILDING)	W1	1.20	1.20	10
A1 (RESIDENTIAL BUILDING)	W	1.80	1.20	09

UnitBUA Table for Block :A1 (RESIDENTIAL BUILDING)

FLOOR	Name	UnitBUA Type	UnitBUA Area	Carpet Area	No. of Rooms	No. of Tenement
GROUND FLOOR PLAN	SPLIT 1	FLAT	83.92	64.96	4	1
FIRST FLOOR PLAN	SPLIT 2	FLAT	130.68	97.26	4	1
SECOND FLOOR PLAN	SPLIT 2	FLAT	0.00	0.00	3	0
Total:	-	-	214.60	162.22	11	2

### Block USE/SUBUSE Details

Block Name	Block Use	Block SubUse	Block Structure	Block Land Use Category
A1 (RESIDENTIAL BUILDING)	Residential	Plotted Resi development	Bldg upto 11.5 mt. Ht.	R

Required Parking(Table 7a)

Type	Cubl los	Area	Un	its		Car	
Туре	Subose	(Sq.mt.)	Reqd.	Prop.	Reqd./Unit	Reqd.	Prop.
Residential	Plotted Resi development	50 - 225	1	-	1	2	-
Total :		-	-	-	-	2	2
		Residential Plotted Residevelopment	Residential Plotted Residevelopment 50 - 225	Residential Plotted Residevelopment 50 - 225 1	Residential Plotted Residevelopment SubUse (Sq.mt.) Reqd. Prop.	Residential Plotted Residevelopment 50 - 225 1 - 1	Residential Plotted Residevelopment 50 - 225 1 - 1 2

Parking Check (Table 7b)

Vehicle Type	Re	eqd.	Achieved		
venicie rype	No.	Area (Sq.mt.)	No.	Area (Sq.mt.)	
Car	2	27.50	2	27.50	
Total Car	2	27.50	2	27.50	
TwoWheeler	-	13.75	0	0.00	
Other Parking	-	-	-	46.09	
Total		41.25		73.59	

FAR &Tenement Details

Block	No. of Same Bldg	Total Built Up Area (Sq.mt.)	Deductions (Area in Sq.mt.)		Proposed FAR Area (Sq.mt.)	Total FAR Area (Sq.mt.)	Tnmt (No.)
			StairCase	Parking	Resi.		
A1 (RESIDENTIAL BUILDING)	1	313.10	14.58	73.59	214.60	224.93	02
Grand Total:	1	313.10	14.58	73.59	214.60	224.93	2.00

#### Approval Condition :

& around the site.

#### This Plan Sanction is issued subject to the following conditions :

1.Sanction is accorded for the Residential Building at NO-895/J, NO-895/J, VINAYAKA LAYOUT, NAGARABHAVI VILLAGE, YESHWANTHAPURA HOBLI, BANGALORE, Bangalore.
a).Consist of 1Stilt + 1Ground + 2 only.

2.Sanction is accorded for Residential use only. The use of the building shall not be deviated to any other use.

3.73.59 area reserved for car parking shall not be converted for any other purpose.4.Development charges towards increasing the capacity of water supply, sanitary and power main has to be paid to BWSSB and BESCOM if any.5.Necessary ducts for running telephone cables, cubicles at ground level for postal services & space

for dumping garbage within the premises shall be provided.

6.The applicant shall INSURE all workmen involved in the construction work against any accident

the applicant shall INSURE all workmen involved in the construction work against any accident / untoward incidents arising during the time of construction.
7.The applicant shall not stock any building materials / debris on footpath or on roads or on drains.

The debris shall be removed and transported to near by dumping yard.

8. The applicant shall maintain during construction such barricading as considered necessary to prevent dust, debris & other materials endangering the safety of people / structures etc. in

9. The applicant shall plant at least two trees in the premises.10. Permission shall be obtained from forest department for cutting trees before the commencement

11.License and approved plans shall be posted in a conspicuous place of the licensed premises. The building license and the copies of sanctioned plans with specifications shall be mounted on a frame and displayed and they shall be made available during inspections.

12.If any owner / builder contravenes the provisions of Building Bye-laws and rules in force, the Architect / Engineer / Supervisor will be informed by the Authority in the first instance, warned in the second instance and cancel the registration if the same is repeated for the third time.

13.Technical personnel, applicant or owner as the case may be shall strictly adhere to the duties and responsibilities specified in Schedule - IV (Bye-law No. 3.6) under sub section IV-8 (e) to (k).

14.The building shall be constructed under the supervision of a registered structural engineer.

15.On completion of foundation or footings before erection of walls on the foundation and in the case of columnar structure before erecting the columns "COMMENCEMENT CERTIFICATE" shall be obtained.

16.Drinking water supplied by BWSSB should not be used for the construction activity of the building.

17.The applicant shall ensure that the Rain Water Harvesting Structures are provided & maintained in good repair for storage of water for non potable purposes or recharge of ground water at all times having a minimum total capacity mentioned in the Bye-law 32(a).

18.If any owner / builder contravenes the provisions of Building Bye-laws and rules in force, the authority will inform the same to the concerned registered Architect / Engineers / Supervisor in the first instance, warn in the second instance and cancel the registration of the professional if the same is repeated for the third time.

19. The Builder / Contractor / Professional responsible for supervision of work shall not shall not materially and structurally deviate the construction from the sanctioned plan, without previous approval of the authority. They shall explain to the owner s about the risk involved in contravention of the provisions of the Act, Rules, Bye-laws, Zoning Regulations, Standing Orders and Policy Orders of the BBMP.

20. In case of any false information, misrepresentation of facts, or pending court cases, the plan

sanction is deemed cancelled.

Special Condition as per Labour Department of Government of Karnataka vide ADDENDUM

(HosadaagiHoodike) Letter No. LD/95/LET/2013, dated: 01-04-2013 :

## Applicant / Builder / Owner / Contractor and the construction workers working in the construction site with the "Karnataka Building and Other Construction workers Welfare

Board"should be strictly adhered to

2. The Applicant / Builder / Owner / Contractor should submit the Registration of establishment and list of construction workers engaged at the time of issue of Commencement Certificate. A copy of the same shall also be submitted to the concerned local Engineer in order to inspect the establishment and ensure the registration of establishment and workers working at construction site or work place.

3. The Applicant / Builder / Owner / Contractor shall also inform the changes if any of the list of

workers engaged by him.

4.At any point of time No Applicant / Builder / Owner / Contractor shall engage a construction worker in his site or work place who is not registered with the "Karnataka Building and Other Construction workers Welfare Board".

#### Note

1.Accommodation shall be provided for setting up of schools for imparting education to the children of construction workers in the labour camps / construction sites.

2.List of children of workers shall be furnished by the builder / contractor to the Labour Department

which is mandatory.

3.Employment of child labour in the construction activities strictly prohibited.

3.Employment of child labour in the construction activities strictly prohibited.
4.Obtaining NOC from the Labour Department before commencing the construction work is a must.
5.BBMP will not be responsible for any dispute that may arise in respect of property in question.
6.In case if the documents submitted in respect of property in question is found to be false or

The plans are approved in accordance with the acceptance for approval by the Assistant Director of town planning (R\_R\_NAGAR) on date:15/05/2019 vide lp number:BBMP/Ad.Com./RJH/0099/19-20 subject to terms and conditions laid down along with this building plan approval.

fabricated, the plan sanctioned stands cancelled automatically and legal action will be initiated.

Validity of this approval is two years from the date of issue.

ASSISTANT DIRECTOR OF TOWN PLANNING (R. R. NAGAR)

BHRUHAT BENGALURU MAHANAGARA PALIKE



EXISTING (To be retained)

EXISTING (To be demolished)

# PLOT BOUNDARY ABUTTING ROAD PROPOSED WORK (COVERAGE AREA)

VERSION NO.: 1.0.9 AREA STATEMENT (BBMP) VERSION DATE: 01/11/2018 PROJECT DETAIL: Authority: BBMP Plot Use: Residential Inward\_No: Plot SubUse: Plotted Resi development BBMP/Ad.Com./RJH/0099/19-20 Land Use Zone: Residential (Main) Application Type: Suvarna Parvangi Proposal Type: Building Permission Plot/Sub Plot No.: NO-895/J Khata No. (As per Khata Extract): KHATHA NO-707/895/J Nature of Sanction: New Locality / Street of the property: NO-895/J, VINAYAKA LAYOUT Location: Ring-III NAGARABHAVI VILLAGE, YESHWANTHAPURA HOBLI, BANGALORE Building Line Specified as per Z.R: NA Zone: Rajarajeshwarinagar Ward: Ward-073 Planning District: 301-Kengeri AREA DETAILS: SQ.MT. AREA OF PLOT (Minimum) 129.95 NET AREA OF PLOT (A-Deductions) 129.95 COVERAGE CHECK Permissible Coverage area (75.00 %) 97.46 Proposed Coverage Area (64.58 %) 83.92 Achieved Net coverage area ( 64.58 % 83.92 Balance coverage area left ( 10.42 % ) 13.54 FAR CHECK Permissible F.A.R. as per zoning regulation 2015 (1.75) 227.40 Additional F.A.R within Ring I and II (for amalgamated plot -) 0.00 Allowable TDR Area (60% of Perm.FAR) 0.00 Allowable max. F.A.R Plot within 150 Mt radius of Metro station ( - ) Total Perm. FAR area (1.75) 227.40 Residential FAR (95.41%) 214.59 Proposed FAR Area 224.92 Achieved Net FAR Area (1.73 224.92

#### Approval Date: 05/15/2019 2:00:55 PM

Balance FAR Area (0.02)

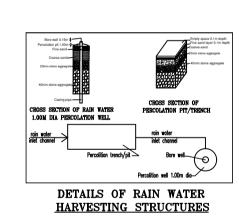
Proposed BuiltUp Area

Achieved BuiltUp Area

#### Payment Details

BUILT UP AREA CHECK

Sr No.	Challan Number	Receipt Number	Amount (INR)	Payment Mode	Transaction Number	Payment Date	Remark
1	BBMP/0853/CH/19-20	BBMP/0853/CH/19-20	1691	Online	8353038561	04/24/2019 2:00:56 PM	-
	No.	Head			Amount (INR)	Remark	
	1	9	Scrutiny Egg				



2.48

313.10

313.10

OWNER / GPA HOLDER'S SIGNATURE

OWNER'S ADDRESS WITH ID NUMBER & CONTACT NUMBER: SRI. GANESH. C. N NO-895/J, VINAYAKA LAYOUT, NAGARABHAVI VILLAGE, YESHWANTHAPURA HOBLI, BANGALORE NO-895/J, VINAYAKA LAYOU ARABHAVI VILLAGE, YESHWANTHAPULLI, BANGALORE

ARCHITECT/ENGINEER
/SUPERVISOR 'S SIGNATURE
A.Lakshmipathy No-U-33, Manjamma
Nilaya,14th cross, 9th main, 1st floor,
Simming Pool extension, Malle-Linear No-U-33, Manjamma Nilaya,14
main, 1st floor, Simming Pool e

\_\_, Malleshwaram BCC/BL-3.6/E:ังzอษ:บช-บษ PROJECT TITLE : RESIDENTIAL BUILDING

PLAN SHOWING THE PROPOSED RESIDENTIAL BUILDING AT SITE NO-895/J, KHATA NO-707/895/J, VINAYAKA LAYOUT, NAGARABHAVI VILLAGE, YESHWANTHAPURA HOBLI, WARD NO-73, BANGALORE.

DRAWING TITLE : 1242227919-14-05-2019 01-19-16\$\_\$GANESH

SHEET NO: 1